

Parks & Open Space Plan Update 2025-2030

April 3, 2024 – Lussier Family Heritage Center



Dane County Parks Planning and Development Team



Chris JamesPark Planning Manager



Lindsay KoehnkeLandscape Architect



Dan SchmittLandscape Architect



Alex DeSmidtSenior Landscape Architect



Jeff PreyLTE Park Planner

Dane County Parks Welcome



Joleen Stinson
Parks Director






Meeting Notification Summary

- Press release sent out on March 20th
- Dane County Parks Constant Contact e-vite on March 20th
- Posted to Dane County Parks events page on March 20th
- Public information meeting, <u>not</u> a public hearing
- Not a Park Commission meeting, no action items or official business
- Hybrid meeting, virtual or in-person option
- Opportunity for virtual attendees to provide chat comments/questions at the end of the meeting





slido



Join at slido.com #3197181

slido



What is your preferred way to be notified of an upcoming public information being hosted by Dane County Parks?

Parks and Open Space Plan Update Meeting Agenda

- Dane County Parks Overview
- Current Central Dane County Projects
- Parks and Open Space Overview
- Planning Process and Schedule
- Demographics/Recreation Trends Overview
- Current POSP Staff Level Topics
- Public Input/Virtual Chat









slido



What do you think of first when you hear "Dane County Parks?"

Dane County Parks Overview

Dane County Parks welcomes 5 million visitors annually and manages over 18,000 acres of land, largest county <u>park</u> system in Wisconsin!

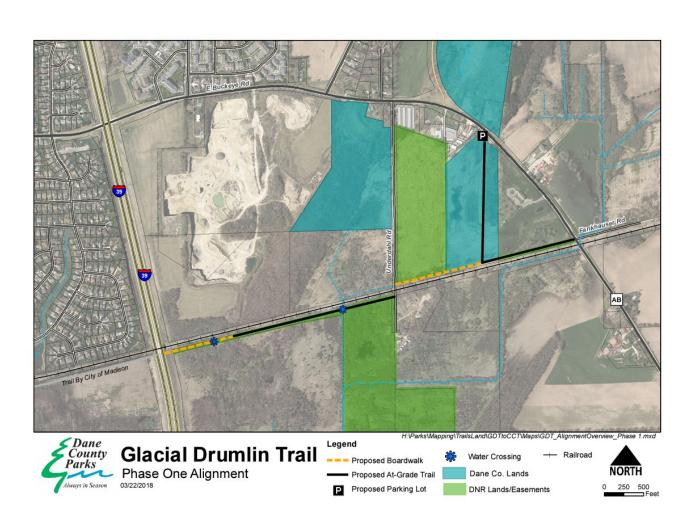
- 25 Recreation Parks (8 Dog Parks, 2 Disc Golf Courses, 4 Lake Access)
- 20 Wildlife Areas
- 14 Natural Resource Areas
- 4 Historical or Cultural Sites
- 2 Forests
- Over 100 miles of trails (bike, equestrian, & cross-country ski)
- Over 3,000 acres of conservation & streambank easements
- 5 campgrounds & multiple adult & youth group camp sites
- Lussier Family Heritage Center





Glacial Drumlin to Capital City Connector Trail

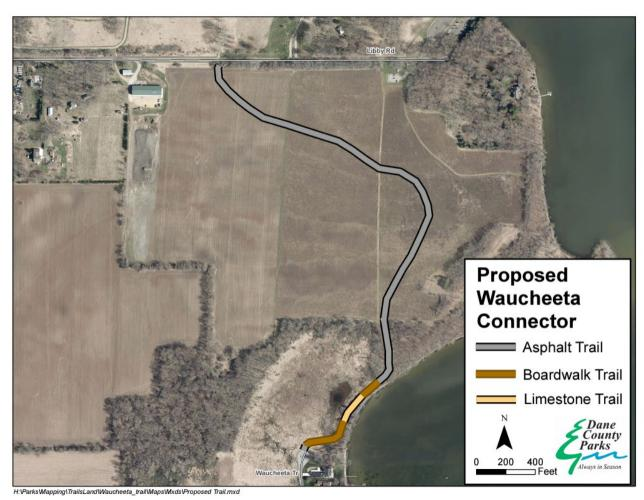
- Dane County, the Village of Cottage Grove,
 City of Madison, WI DOT, & WDNR are
 continuing to plan for the segment of the
 Glacial Drumlin State Trail beginning at the I go bridge in Madison and extending east to
 Buckeye Rd. in the Town of Cottage Grove
- Future segments of the trail will generally parallel the existing railroad corridor to Vilas Rd. and are anticipated to be a combination of paved trail, bridges, and boardwalks
- https://lwrd.countyofdane.com/CurrentProje cts/Detail/23/4





Waucheeta Connector Trail

- Dane County Parks in coordination with WDNR and the Town of Dunn planned a shared use trail through Capital Springs Centennial State Park (WI DNR)
- The trail will provide connections to Goodland County Park, William G. Lunney Lake Farm Park, the Capital City Trail, and the LYRT
- Completion 2024
- https://lwrd.countyofdane.com/CurrentProje cts/Detail/14/4





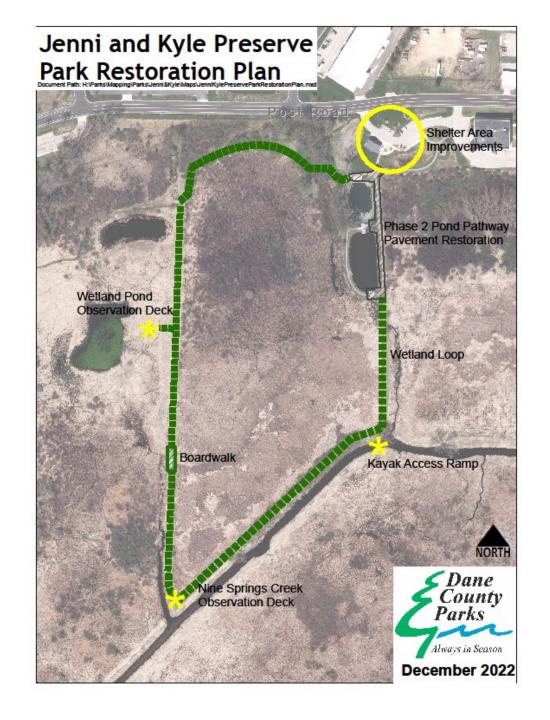
Cherokee Marsh Wildlife Area – Agricultural Wetland Mitigation Bank

- Dane County is partnering with the WDNR, NRCS, Wisconsin Waterfowl Association, & U.S. Fish & Wildlife Service to restore ~31 acres of wetland & prairie adjacent to the Yahara River
- Funded through the NRCS Wetland
 Mitigation Banking Program to develop an agricultural wetland mitigation bank
- https://lwrd.countyofdane.com/CurrentProje cts/Detail/Agricultural-Wetland-Mitigation-Bank



Jenni and Kyle Park Restoration

- Existing path and pavement restoration
- Landscape replacement/restoration
- New accessible paths, viewing platforms
- Kayak access
- Made possible through generous donation from the Jenni and Kyle Foundation
- Completion 2025





Babcock Park Boat Landing Accessibility Improvements

- New mooring and fishing piers
- Improved accessible pathways/circulation
- Future kayak landing
- Enhanced storm water treatment
- Made possible through generous donation from the Jenni and Kyle Foundation
- Completion 2025

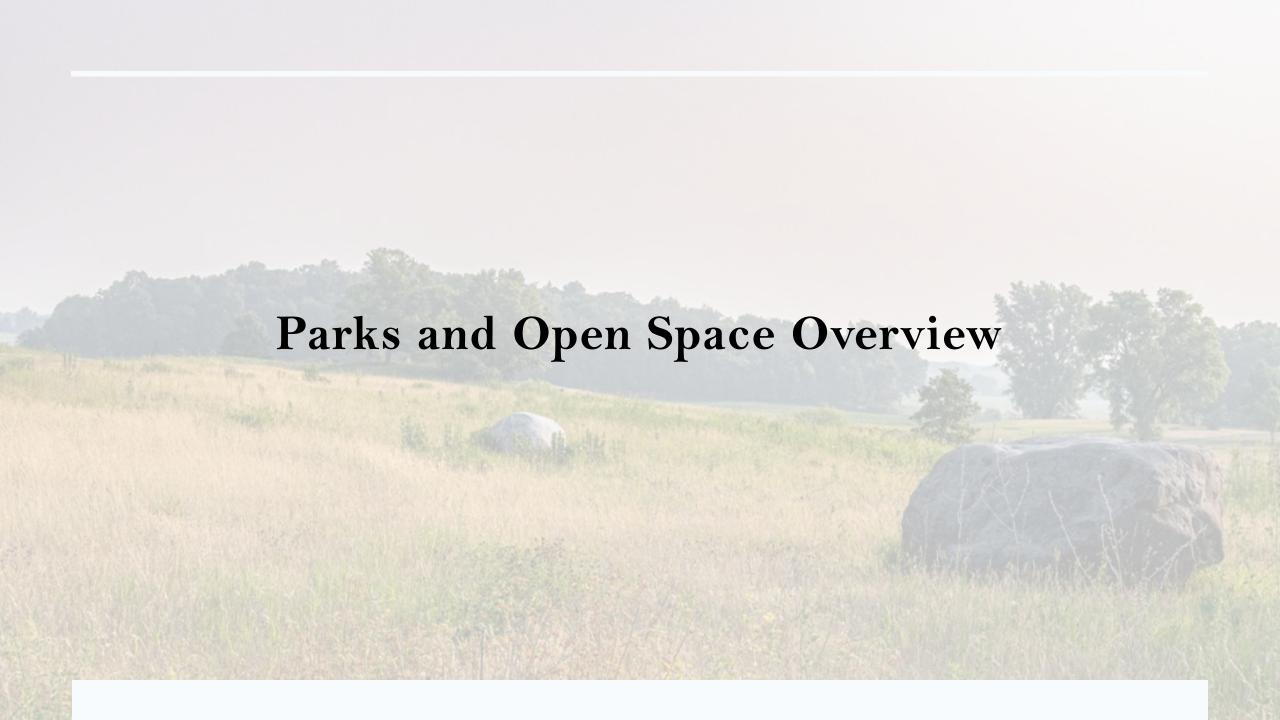




Dog Park Vault Restrooms

- Badger Prairie County Park
- Prairie Moraine County Park
- Completion Spring 2024





50 Plus Years of Parks and Open Space Plans!



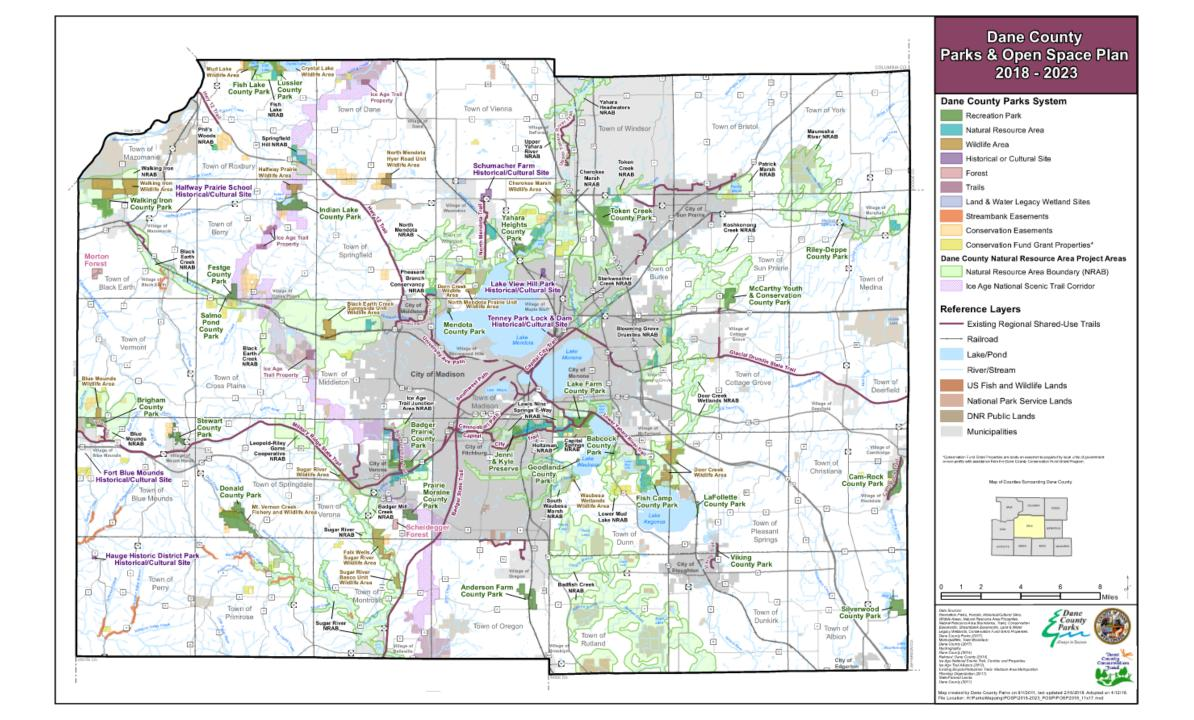


What is the Parks and Open Space Plan?

- First plan was completed in 1970
- Provides a common vision for park, recreation, and resource protection initiatives county-wide
- Provides a 'check-in' opportunity for Dane County Parks to interact with Partners/Public/Stakeholders
- Stewardship grant eligibility
 - Must be updated every 5 years









What the Plan is NOT...

- A Land Use Plan or Zoning tool
 - Unless a local unit of government adopts it
- A trail development plan
- A park development plan

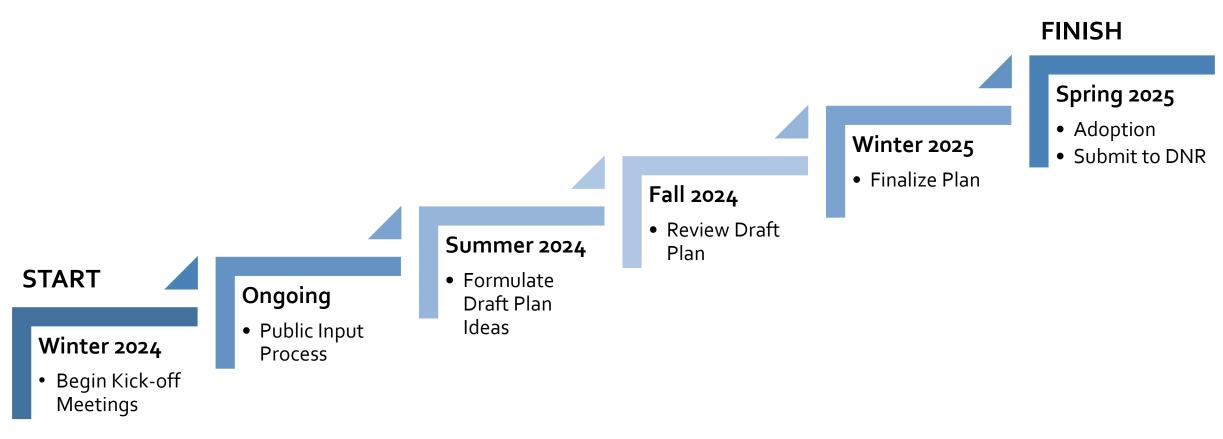




Planning Process



Planning Process Timeline





Current Plan Update Status

In Process....

- Public input meetings
- Online survey
- Land & facility inventory
- Population analysis
- Recreation needs analysis











Overall...The 2018-2023 Dane County
Parks and Open Space Plan is still
actively being implemented and the
majority of the plan recommendations
will continue to be valid



Demographics

Statistics that describe population and their characteristics

• Population size, age, race, etc.







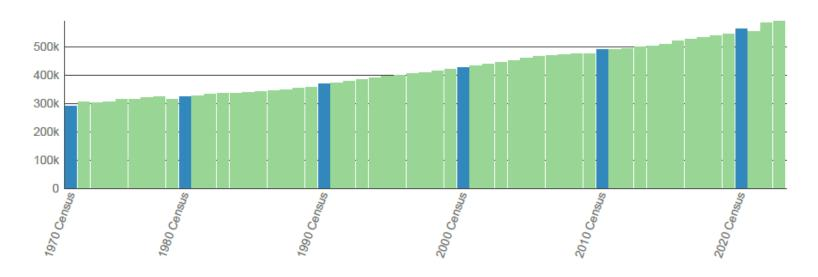
Demographics - Population

Dane County is the fastest growing county in Wisconsin and has the second highest population in the state.

- Dane County makes up 10% of Wisconsin's population
- The population has grown 16.1% from 2010 to 2022

Population Estimates over Time: 1970-2023

Dane County Estimated Population
Dane County Census Population



Source: Wisconsin Population and Housing Estimates



Increasing Population Size and Growth Rate

Planner's Perspective – Why does it matter?

- Consistent increasing trends in both population size and growth suggest continued need for system-wide planned park expansion
- Avoid "loving our parks to death"



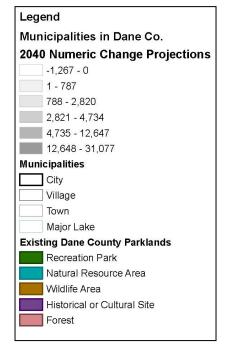


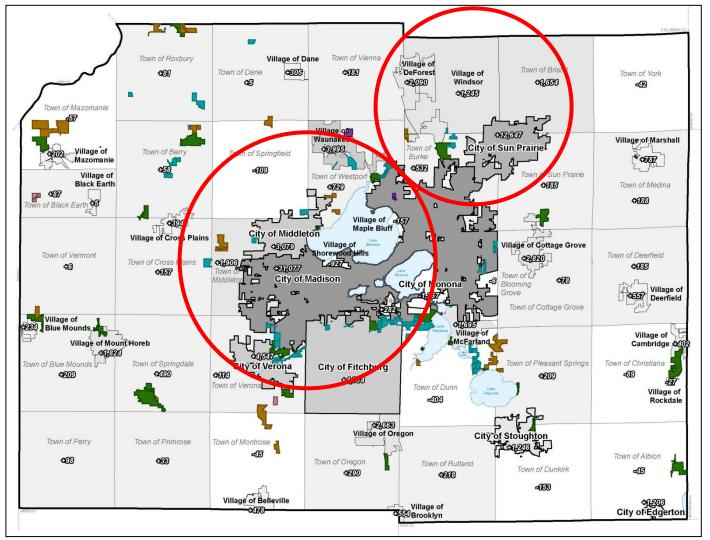




Dane County 2040 Numeric Population Projections

Based on the 2017 population growth estimates and the projections for future growth by 2040, the most growth is expected in the center and the north east quadrant of the County.







Increasing Population Areas

Planner's Perspective – Why does it matter?

- Plan for locations of future regional parks
- Plan for future regional trail connections
- Identify future acquisition priorities



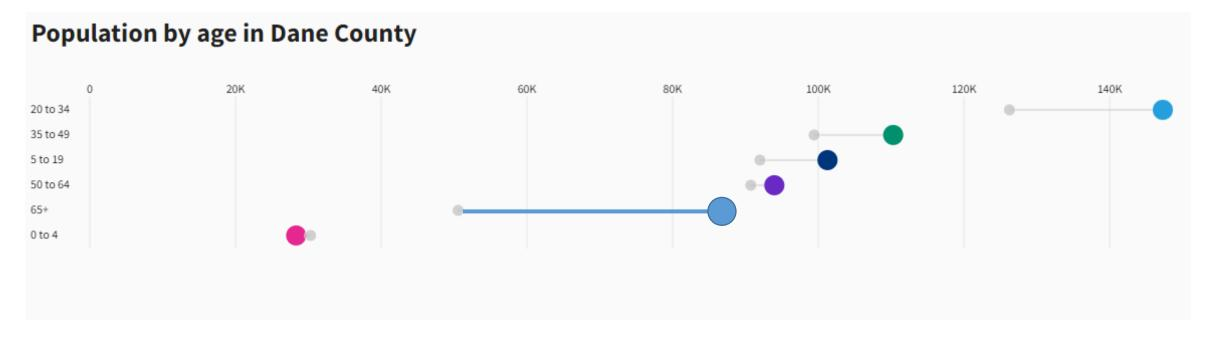




Demographics - Age

Among six age groups — o to 4, 5 to 19, 20 to 34, 35 to 49, 50 to 64, and 65 and older

- The 65+group was the fastest growing between 2010 and 2022 with its population increasing 72.2% between 2010-2022.
- The o to 4 age group declined the most dropping 6.5% between 2010 and 2022.



Source: USA Facts

Increasing Age Trend

Planner's Perspective – Why does it matter?

- Provide for multi-generational recreation uses and spaces
- Provide enhanced accessibility at recreation parks and developed access areas







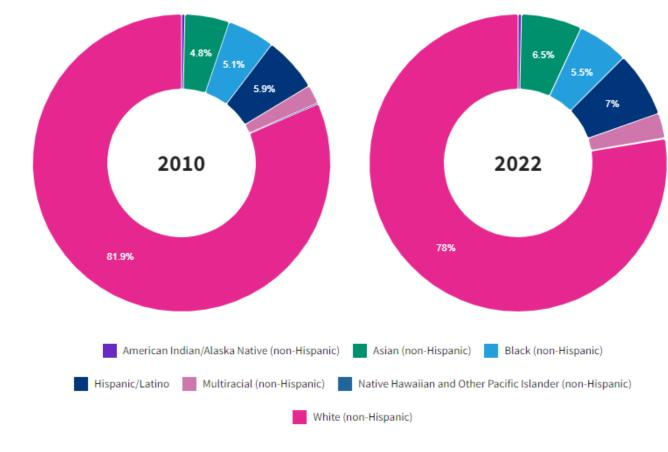


Demographics – Dane County Race/Ethnicity

It is important to understand the race and ethnicity demographics within Dane County to effectively plan parks that are equitable and inclusive to all residents.

- Diversity increased from 2010 to 2022
- Asian population grew the most with a 1.7% increase

Racial makeup of Dane County





Source: USA Facts

Diversity and Recreation in the US

- National recreation trend planners estimate that 72% of people participating in outdoor recreation currently are white
- If outdoor recreation participants do not become more diverse over the next 30 years, total outdoor participation rates in the US could fall from 54% to 40% Source: Outdoor Foundation – 2022 Outdoor Participation Trends Report









Diversity and Recreation Users

Planner's Perspective – Why does it matter?

- Inclusion of All People in Parks
- Sustain future support for conservation of public lands and parks
- Better understand what types of recreation are needed
- Eliminate barriers in parks









Demographics Summary

- Dane County's population is the second highest in the state and is estimated to continue to be the fastest growing county in the state Dane County's 65 and older population is estimated to continue to be the fastest growing age range
- Dane County has one of the most diverse populations in the state













slido



If you had to choose one (1) favorite outdoor recreation activity to participate in, which one would it be?

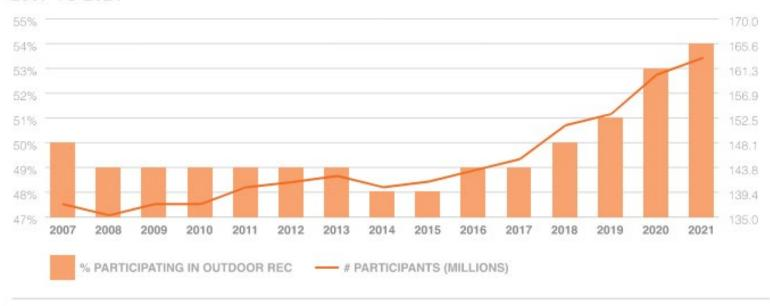
⁽i) Start presenting to display the poll results on this slide.

Current National Recreation Participation Trends

 Pandemic increased new and returning outdoor participants by 26% - 2021 had the highest ever recorded.

OUTDOOR PARTICIPATION GROWTH TRENDS

2007 TO 2021





Source: NRPA – 2022 Outdoor Participation Trends Report

Current National Recreation Trends

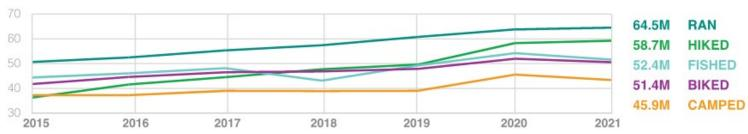
INTEREST LEVEL OF OUTDOOR ACTIVITIES BY RACE/ETHNICITY

INTEREST LEVEL	ASIAN/PACIFIC ISLANDER PERSONS	AFRICAN AMERICAN/BLACK PERSONS	HISPANIC/ LATINX PERSONS	WHITE PERSONS
1	23.8%	15.4%	20.8%	22%
2	22.3%	11.8%	17.9%	18.7%
3	16.7%	10.8%	17%	17.7%
4	17.7%	7.2%	15.7%	16.9%
5	9.8%	6.3%	13.8%	15.4%



TOP FIVE OUTDOOR ACTIVITIES (MILLIONS OF PARTICIPANTS)





Source: NRPA – 2022 Outdoor Participation Trends Report



National Recreation Trends

Planner's Perspective – Why does it matter?

- Dane County has a strong population of out of state residents, migration trends continue to increase
- In general, national trends are a good barometer of what is happening in local recreation









Current Dane County Recreation Trends

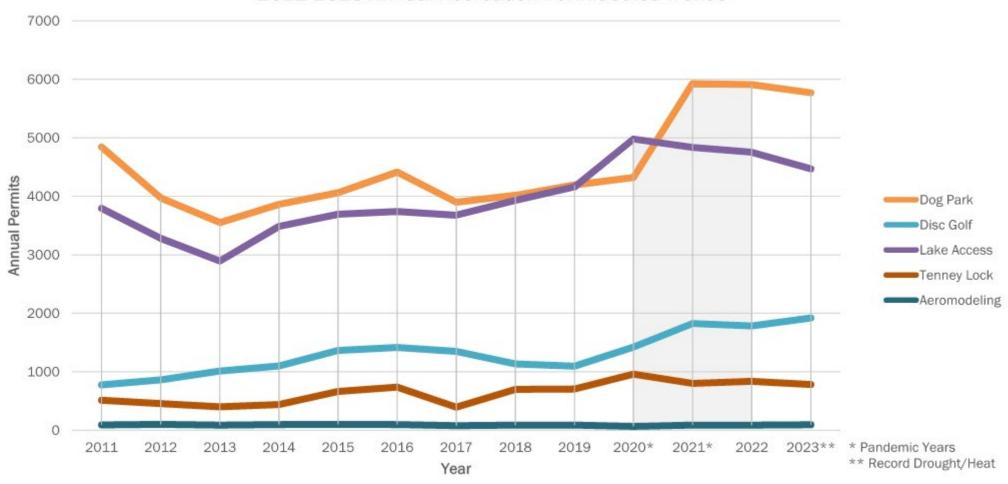
Walking	48.1%
Dog Orientated (Parks)	43.1%
Swimming	40.0%
Running	27.5%
Beach	25.6%
Backpack Hiking	22.6%
Hiking	21.9%
Bicycling	18.0%
Visit Zoo	17.4%
Basketball	16.6%
Fishing	16.5%



Source: MRI-Simmons Survey of the American Consumer

Current Dane County Recreation Trends



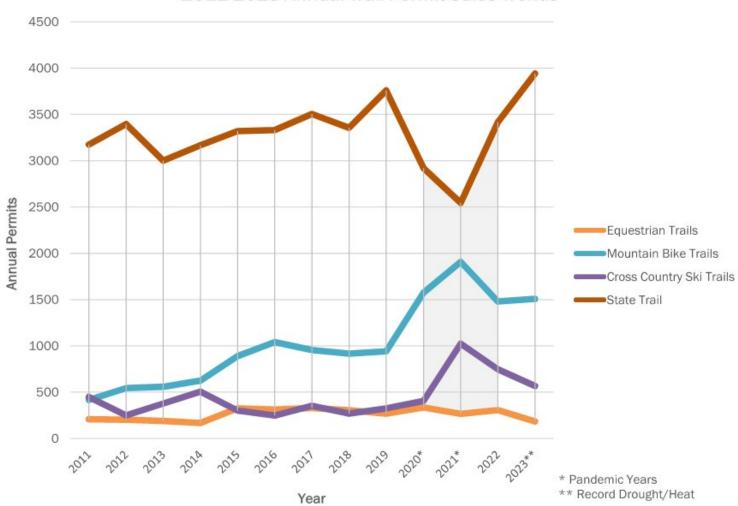




Source: Dane County Parks

Current Dane County Trail Trends







Source: Dane County Parks

Recreation Trend Summary

- Outdoor recreation participation increased dramatically both nationally and locally during the pandemic
- Post pandemic participation rate of increase is moderating but appears to be maintaining higher levels than pre-pandemic
- Running, walking, hiking, biking, and fishing were the top 5 most popular national recreation activities
- Dog exercise areas, biking, hiking, fishing, boating, camping, outdoor education, and disc golf continue to be popular activities in Dane County Parks

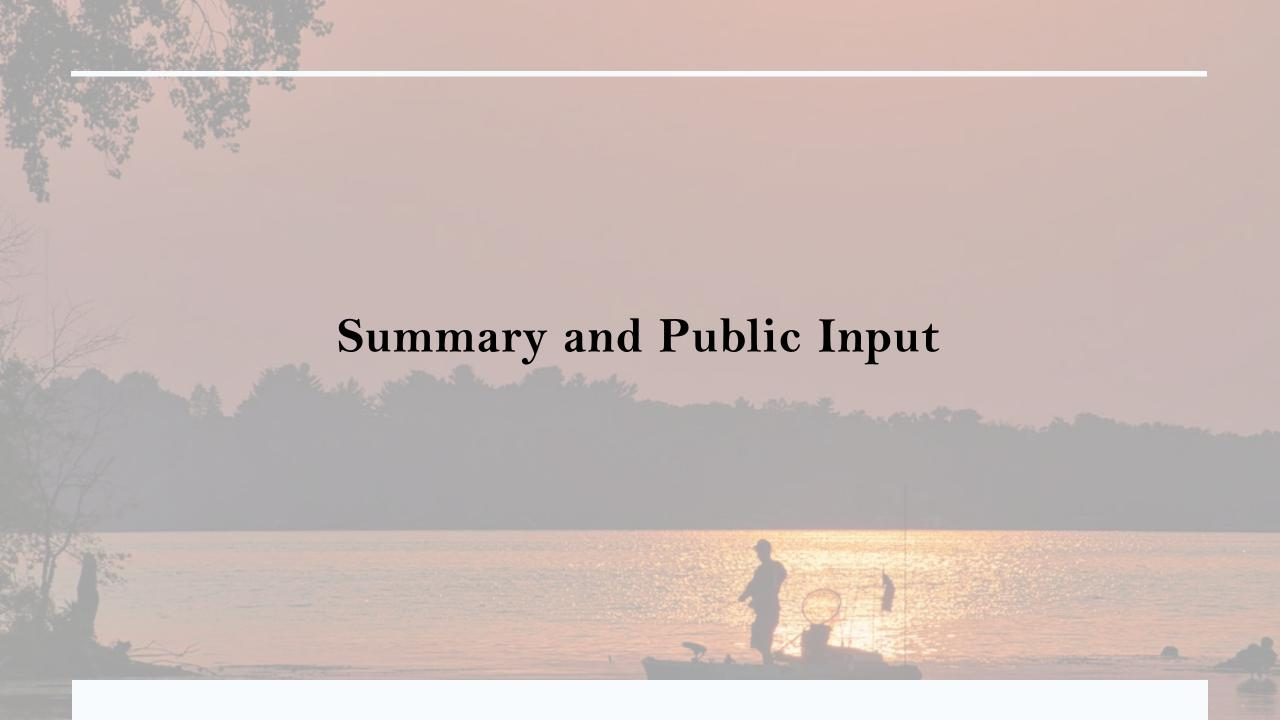




Current Parks/LWRD Staff Level Topics

- Regional trail project priorities
- Improving accessibility and inclusivity
- LWRD/Parks stream and wetland restoration projects
- Measuring carbon sequestration for restoration projects
- Renewable and green energy
- Climate change impacts on parks & recreation
- Cultural resource preservation practices and policies
- Pandemic impacts on parks & recreation
- How do we sustain maintenance for an expanding system
- Expanding outdoor education and strategic engagement





Meeting Takeaways

- Dane County is the second largest and fastest growing county in Wisconsin
- Dane County Parks is the largest metro county park system in WI
- Fastest growth areas continue to be central and northeast area of the county
- Overall population continues to trend older
- Walking, running, hiking, biking, and fishing continue to be some of the most popular outdoor past times, nationally and locally
- Dog parks, disc golf, multi-use trails, lake access sites, camping, and outdoor education are popular Dane County Parks outdoor activities



What You Need to Know about the POSP

- The Dane County Parks and Open Space Plan provides a countywide common vision for park, recreation, and resource protection initiatives
- The plan is updated every 5 years
- Dane County Parks will be gathering public comments/ideas through June 2024
- Draft Parks and Open Space Plan available for review Fall of 2024









How You Can Provide Feedback on the 2025-2030 Dane County POSP?

- Written comment forms
- Email comments: james@countyofdane.com
- Mail comments:

Dane County Parks


Attn: Chris James

4212 Robertson Road

Madison, WI 53714



Take the 2025-2030 POSP Survey



We Want to Hear From You!

Please....

- Respect your allotted time limit 3 minutes
- Virtual participants enter questions/comments in chat
- Do not interrupt or interject while others are commenting
- Do not laugh at someone else's idea
- Refrain from talking while others are commenting



We'll be here as long as we can afterward to answer additional questions.







Contact Information

CHRIS JAMES

PARK PLANNING MANAGER

PHONE:

(608) 235-2252

EMAIL:

james@countyofdane.com

WEBSITE:

danecountyparks.com

Join us!







